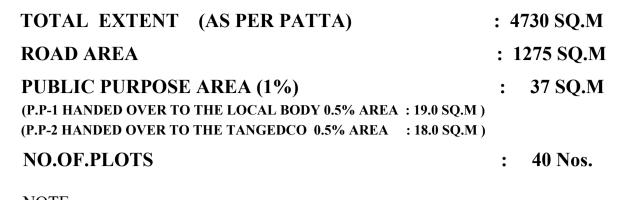
S.NO.512 VACANT PLOTS APPROVED LAYOUT S.NO.511 ACANT PLOTS / S.NO:528 VACANT LAND S.NO:529/2A2 VACANT LAND S.NO:529/2B2 KUNDRATHUR PANCHAYAT UNION LAY OUT OF HOUSE SITES IN S.Nos. 529/2A1 & 529/2B1 OF GERUGAMBAKKAM VILLAGE. SCALE - 1:800 (ALL MEASUREMENTS ARE IN METRE)



NOTE:

1. SPLAY-1.5MX1.5M 2. MEASUREMENTS ARE INDICATED EXCLUDING SPLAY DIMENSION

3. ROAD AREA WERE HANDED OVER TO THE LOCAL BODY VIDE GIFT DEED DOCUMENT No. 181/2024, DATED: 10.01.2024, @ SRO PAMMAL PUBLIC PURPOSE AREA-1

PUBLIC PURPOSE AREA-2

(RESERVED FOR TANGEDCO)

CONDITIONS :

(I) THE FOLLOWING CONDITIONS OF PWD VIDE CE, WRD, CHENNAI REGION, CHEPAUK, CHENNAI-5, LETTER NO. DB/T5(3) / 02097/F - GERUGAMBAKKAM VILLAGE)/06612/ 2023/DATED:25.08.2023 ARE TO BE COMPLIED BY THE APPLICANT BEFORE SANCTION OF THE LAYOUT.

1. The applicant land should be filled with earth filling with proper compaction to the minimum level of (16.020m (ie.,) 1.780m below the TBM of Adayar River at tharapakkam village(+)14.240m. To protect the site from inundation during floods, The process of earth filling and compaction should be done in layers of not more than 030metre depth to achieve required degree of compaction for the depth from (+)0.830m to (+)0.950m depending upon the existing field levels. Also, the applicants should provide emergency pumping operation for the seepage water, if it is proposed to have basement floor and as well as dewatering arrangements during flood periods. The all round pavement level within the site should not be less than (+)16.020m and the regular habitation should not be below MFL. 2. The applicants should clearly demarcate boundary of their land before commencement of any developmental activities in the presence of Revenue, Local body and WRD authorities concerned without fail and should not encroach the Government land and the same should be maintained as it is in the Revenue records

3. The permission granted to the applicants, should not be altered / modified / changed to any others. Based on the records submitted by the applicants, the permission is granted. If any documents seem to be fake / manipulated / fabricated, in future the above permission will be cancelled without any correspondence. Hence, the applicants are solely responsible of genuinety of the documents submitted. 4. The WRD officers should be allowed to inspect the site at any time, during execution and thereafter, if necessary. Advance intimation should be given to the WRD officers concerned before commencement of work.

5. The applicants should abide by the rules and regulation of the WRD from time to time. The applicants should also abide court of law of both State & Central Government from time to time. 6. WRD is giving opinion only in connection with the inundation aspect and does not deliver any rights to the applicants to encroach the WRD / Government Lands / river. The NOC for this site from the WRD is purely issued on the basis of inundation point of view

Technical Suggestions: a. The applicants should prepare the layout proposal by considering the suitable internal storm water drainage network drain as micro drains and lateral drain of suitable size within the site as per site condition. The same should be connected to the local drain / channel, rainwater harvesting, roads with road side drain and sewerage treatment plant and its disposal and garbages / debris and other solid waste management as per norms in extense within the applicant's land according to existing rules in force and LW5 should get proper approval from competent authority without fail. The sewage any unhygienic drainage (Treated or Untreated) should not be let into drain/channel/course at any cost and the debris and other materials should not be dumped into the drain / surplus course obstructing free flow of water. The applicants should make drainage network, at their own cost and the same is to be connected to natural storm water drainage / channel. There should not be any

hindrance to the free flow of internal drain to downstream. b. The necessary setback distance should be provided within the site as per site condition as per the norms in existence and as per the rules in force of CMDA (as per the circular issued by the office of the Commissioner of Town & Country Planning. Chennai - 2 vide Roc. No. 4367/2019-BA2 / Dated: 13.03.2019) during development and there should not be any construction activities in future also, the CMDA should issue completion certificate only after obtaining compliance certificate NOC from WRD

C. The applicants should get clearance certificate for this site from the Revenue department to make sure that the site is not an encroached property from the water body as well as confirming this proposed site boundaries

d. The sewage water from the applicant land should not let into the drain and for the disposal of the sewage water, suitable arrangements should be made for the same by the applicants, and as well as the construction materials/debris/garbages should not be dumped into the channel/river/tank at any cost. At any cost, sewage / sullage should not be let into channel/river, and the garbages, debris and construction materials should not be dumped into the channel/river restricting the free flow of water.

The owner of the document received from the applicants in respect to the ownership is purely of applicant's responsibility and it is only for reference purpose to this department. The legal validity of this document should be verified by the Development / Revenue authorities. The specific remarks on inundation are purely issued on technical grounds in respect to the physical location of land. Failing to comply with any of the above conditions, WRD reserves rights to withdraw the Technical opinion on inundation point of view to the above proposed site and in event, the applicants shall not be eligible for any compensation whatsoever and as well as legal entity.

(II) LOCAL BODY SHOULD ENSURE COMPLIANCE OF ALL THE CONDITIONS STIPULATED BY PWD IN THEIR LETTER NO.DB/T5(3)/02097/F GERUGAMBAKKAMVILLAGE)/06612/ 2023/DATED:25.08.2023 OBTAIN A LETTER FROM PWD CONFIRMING THE COMPLIANCE OF THE CONDITIONS BEFORE THE SANCTION AND RELEASE OF THE LAYOUT. ARE TO BE COMPLIED BY THE APPLICANT BEFORE SANCTION OF THE LAYOUT.

(III) TNCDBR RULE NO: 47 (11)

THE COST OF LAYING IMPROVEMENTS TO THE SYSTEMS IN RESPECT OF ROAD, WATER SUPPLY, SEWERAGE, DRAINAGE OR ELECTRIC POWER SUPPLY THAT MAY BE REQUIRED AS ASSESSED BY THE CONCERNED AUTHORITY, NAMELY, THE LOCAL BODY AND TAMIL NADU ELECTRICITY BOARD, SHALL BE BORNE BY THE APPLICANT. (IV) THE APPLICANT IS RESPONSIBLE FOR THE SHAPE, SIZE & DIMENSIONS OF THE SITE UNDER REFERENCE.

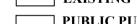
◎ NECESSARY SPACE FOR BUILDING LINE TO BE LEFT AS PER THE RULE IN FORCE WHILE TAKING UP DEVELOPMENT IN EVERY PLOT



SITE BOUNDARY

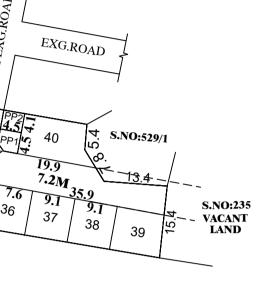
ROADS GIFTED TO LOCAL BODY

EXISTING ROAD



PUBLIC PURPOSE-1 GIFTED TO LOCAL BODY PUBLIC PURPOSE-2 GIFTED TO LOCAL BODY (FOR TANGEDCO)

CONDITION:	<i>,</i>
THE LAYOUT A TO OBTAINING BODY CONCER	
<u>P.P.D</u> L.O	
VIDE LETTER DATE	his Planning Permission Issued under New Rule NCDBR.2019 is subject to final outcome of the /.P(MD) No.8948 of 2019 and WMP (MD) os. 6912 & 6913 of 2019.



FILE NO.L1/0223/2023

APPROVED IS VALID SUBJECT G SANCTION FROM THE LOCAL RNED.

24 **NO :** 2024

APPROVED

RNO : LAYOUT-1 / 0223 / 2023 : 05 / 02 / 2024

OFFICE COPY

FOR CHEIF PLANNER (LAYOUT) CHENNAI METROPOLITAN **DEVELOPMENT AUTHORITY**

